## Edinburgh, Scotland

Opportunity and Appeal

513,210 people

£29,456 annual income per resident

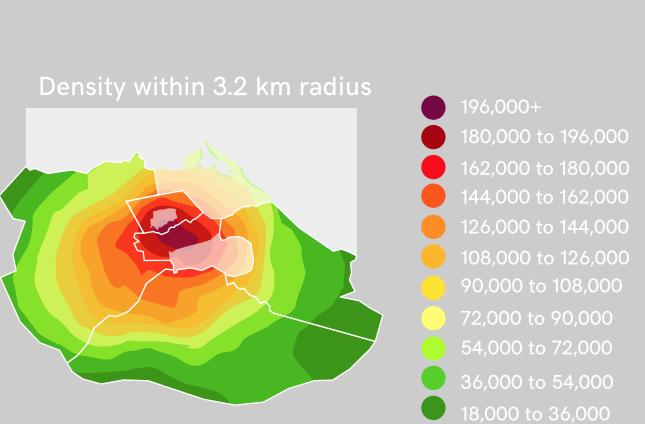
72.8% employed residents aged 16-64
3.85 million tourists per year

75,696 non-UK residents

145th out of 538 rank in cost of living

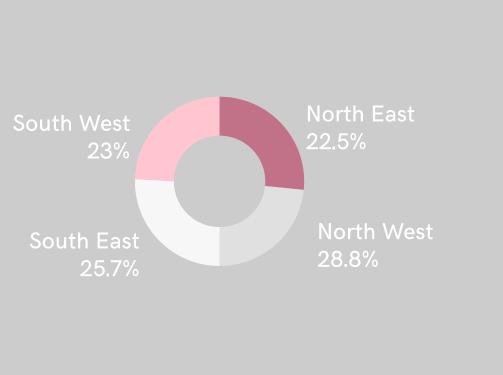
4 universities

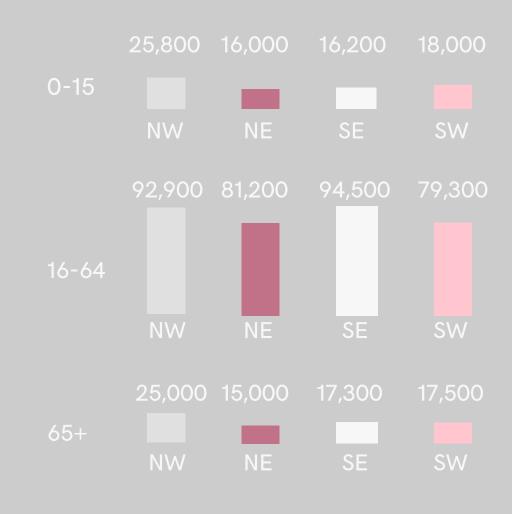
## Localities Firth Control West South South South



### By Locality

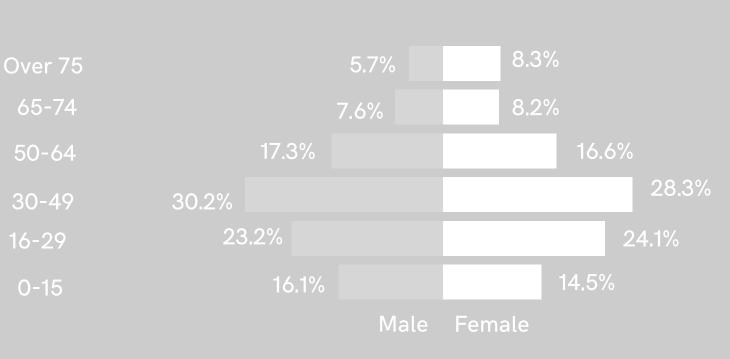
Population



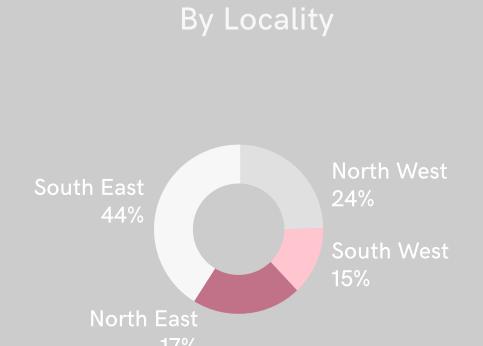


Age Groups by Locality

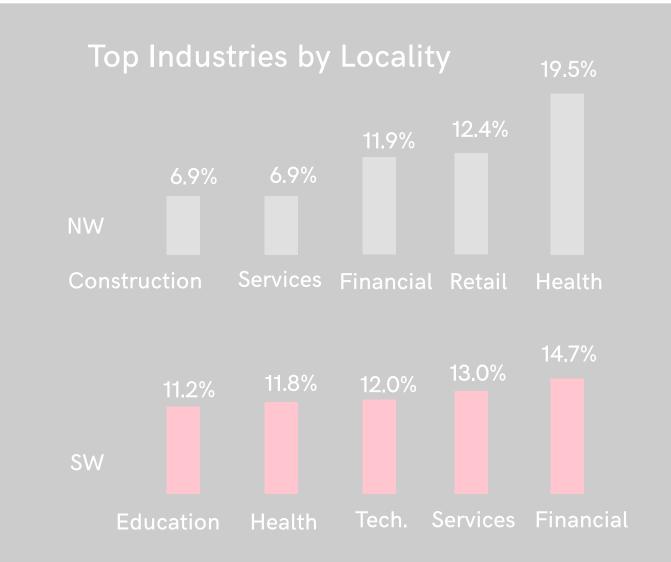
### By Gender



### Employment



Rate



# 7.9% 8.5% 8.9% Public Services Business Retail Health Admin. 8.5% 10.0% 10.2% 11.2% 12.2% Financial Health Business Education Retail Admin.

00 00 00 00 0 6.7% unemployed adults

University Students Nationalities

UE 12%

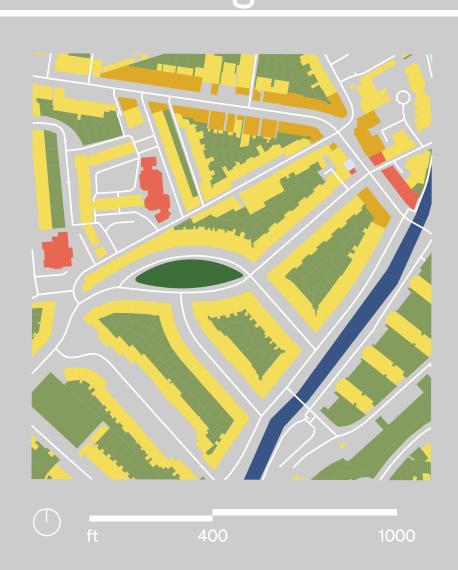
Other UK 25%

Overseas 32%

Scotland 29%



### Stockbridge



Church
Commercial
Mixed Use
Residential
Open Space

Residential
Open Space
Water
Back yards

£800 average monthly rent

Northwest of the castle, Stockbridge was once a village, and it still rather feels like a small town near the heart of the city,

200'x400' average block dimension





Aging Buildings

Eyes on the Streets

### Old Town



Government

ChurchHotelCommercialMuseum/GalleMixed Use

Residential

Open Space

Back yards



£1,000 average monthly rent 500'x400' average block dimension

The Old Town is Edinburgh's historic heart. It is the most comercial and touristic neighborhood of the city.







Leith



Church
Commercial
Mixed Use
Residential
Open Space

Water

Back yards



180'x200' average block dimension £750 average monthly rent 50,030 people

The Port of Leith lies only a couple of kilometers north of Princes Street and is the city's major harbor, opening onto the Firth of Forth.



Day and Night Activity